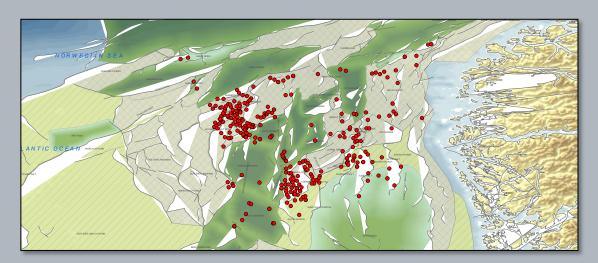
Norwegian North Viking Graben

NEW FOR

2018

Geochemical Interpretation Report



The interpretation report identifies and characterises key source rock intervals, correlating these intervals with oils, condensates and gases within the basin, and includes a regional evaluation of source rock burial and maturation through 1-D modelling of selected wells.

- **Source rock geochemistry**: A regional evaluation of over 13,500 rock samples from 182 wells, considering hydrocarbon potential, kerogen type and maturity, with selected key source intervals considered for molecular and isotopic characteristics for correlation.
- **Hydrocarbon geochemistry**: Interpretation of both the molecular and isotopic composition of over 1200 oils, condensates and stains to evaluate alteration, source maturity and recognition of distinct oil families, prior to an oil-source correlation. The report also presents interpretations on available geochemical data for 471 gas samples from 105 wells.
- 1-D Basin modelling: Models have been produced for 15 drilled wells throughout the Norwegian North Viking Graben region and calibrated to temperature and maturity data. Results are presented for both local burial/maturation history and integrated for a regional evaluation of source maturity.

The report is provided in both printed and digital formats, the comprehensive bound report being accompanied by a CD with copies of the PowerPoint slide sets and text report, and the 1-D models in Zetaware's Genesis format. The Norwegian North Viking Graben Geochemical Database is not included with the report, but is available for separate purchase.

Source Rock Geochemistry

- * Evaluation of >13,500 samples (182 wells)
- * HC source potential by lithostratigraphic unit
- * Key sources identified and characterised

Report cost

Stand-alone price: £35,000 If bought with database: £24.500

For further details please contact: info@igiltd.com

Hydrocarbon Geochemistry

- * Evaluation of 1200 fluid samples
- * Gas geochemistry
- * Oil grouping and oil-SR correlation

1-D Basin Modelling

* 1-D models for 15 drilled wells Regional burial and maturity history



Integrated Geochemical Interpretation Ltd, The Granary, Hallsannery, Bideford, Devon EX39 5HE, UK Phone: +44 (0)1237 471749 Fax: +44 (0)1237 421700 Web: www.igiltd.com

Contents of the report:


1. Introduction

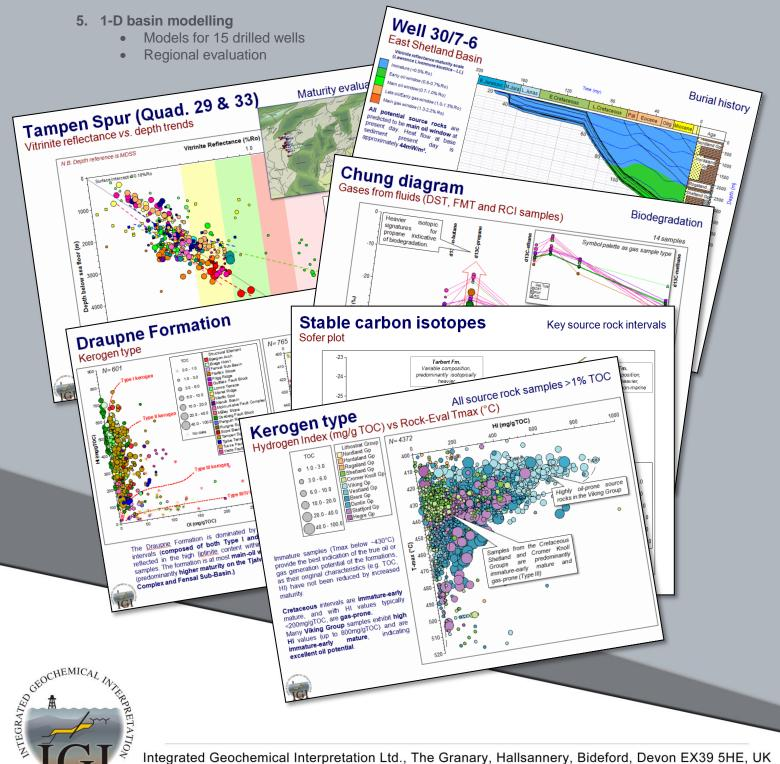
2. Source rock geochemistry

- Overview of the different lithostratigraphic groups
- Evaluation of source rock potential by lithostratigraphic unit
- Initial evaluation of source rock maturity
- Key potential source intervals
- Source characteristics for correlations

3. Oil geochemistry

- Sample integrity and alteration
- Oil maturity
- Oil sources and correlation





Integrated Geochemical Interpretation Ltd., The Granary, Hallsannery, Bideford, Devon EX39 5HE, UK
Phone: +44 (0)1237 471749 Fax: +44 (0)1237 421700 Web: www.igiltd.com